





EYWA: A key tool to the epidemics arsenal

Mirka Rossi Konstantinos Tsaprailis Haris Kontoes

Earth Observation for Epidemics of Vector-borne Diseases / EuroGEO Action Group







Winner of the first "EIC Horizon Prize on Early Warning for Epidemics"































Introduction | A global problem





- Climate Change, globalisation and other drivers are altering ecological conditions for mosquitoes.
- □ Mosquito-Borne Diseases (MBDs) are present in over 100 countries.
- \square 700,000 deaths per year.
- **Malaria**, most lethal for kids aged under five in the sub-Saharan regions.
- ☐ Europe a "hot spot" of West Nile Virus.
- ☐ Chikungunya and dengue fever increased 40% over 1950¹.

Earth Observation for Epidemics of Vector-borne Diseases / EuroGEO Action Group





Working towards a solution



■ Need to control this threat gave birth to the EYWA early warning system.

EARLY WARNING FOR EPIDEMICS

Winner of the first "EIC Horizon Prize on Early Warning for Epidemics"

- **EYWA:** outcome of a 3-year voluntary action.
- Vision: EYWA as a key tool to the epidemics arsenal.
- □ State of the art tool guiding:
 - Vector preventive/control actions.
 - targeted door-to-door awareness.
 - Diverse domains of expertise:
 - Earth Observation,
 - Advanced epidemiological and entomological modeling,
 - Artificial Intelligence/Machine Learning, Big data analytics.
- □ Operational since **2020**.
- 2021: 10 regions in 5 European countries (France, Germany, Greece, Italy, Serbia).
- □ 2021: joining e-shape project, expanding to Cote d'Ivoire and Thailand.
- EYWA: Ist European Innovation Council Horizon Prize on Early Warning for Epidemics!



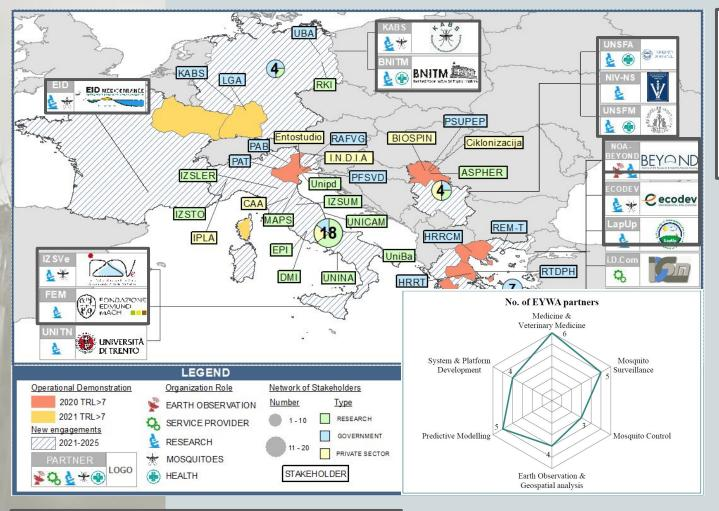
Earth Observation for Epidemics of Vector-borne Diseases / EuroGEO Action Group





Who are we





EYWA team

15 partners5 countries (~30M citizens)

National/International Roles as Reference Entities

Data Handling, Mosquito Surveillance & Control, Medical & Veterinary Medicine from all 5 countries:

BEYOND/NOA, ECODEV, LapUp, AUTH, UTH (GR)

IZSVe, FEM (IT) UNSFA, UNSFM, NIV-NS (SRB)

KABS, BNITM (GER)

EID-Mediterranee (FR)

BEYOND/NOA: Crosscutting role for Big Data manipulation, standardisation, harmonization & storage.

Predictive modelling: BEYOND/NOA, ECODEV, LapUp

System, Web Platform and mobile applications development: BEYOND/NOA, i.D.Com, ECODEV, LapUp

Earth Observation for Epidemics of Vector-borne Diseases / EuroGEO Action Group

Euro **E**

EYWA engages 40 stakeholders globally up to now & has received Letters of Support from: Germany, Italy, Serbia, Greece, USA, Brazil & India

211 publications & more than 44,450 citations









- ☐ EYWA signed an MoU with EC's Joint Research Center (JRC) to expand and exploit the innovation.
- EYWA to provide support to European Health Emergency and Response Authority (HERA).
- Participation in: GEO Health Community of Practice,
 GEO & EuroGEO Symposiums, GEO-CRADLE Initiative,
 EO4GEO community.

Earth Observation for Epidemics of Vector-borne Diseases / EuroGEO Action Group







Expanding the service to non-European territories

- Onboarded to e-shape H2020 project with the major goal of expanding the support of the services to non-European territories, specifically Thailand and Côte d'Ivoire.
- □ Expand the database of entomological & epidemiological data
- ☐ Train and adapt the models to new regions with different climatic and socioeconomic conditions.
- □ Strengthen the models.
- Supporting awareness campaigns.







What does EYWA provide?





- Municipality/Settlement level
- 4 regions in Greece and I region in Italy
- Support **preventive** actions
- Door to door awareness
- 2021: > 31,000 households in Central Macedonia,
 Greece.

■ BAd mosquito abundance model.

- Settlement level.
- 4 regions in Greece
- Mosquito Vision: notifications through app >2400
 villages in Greece
- MAMOTH mosquito abundance model.
 - Trap level.
 - 4 European countries in 2021, more in 2022.
 - Culex, Aedes albopictus and Anopheles.



Euro GEO









□ West Nile Virus specific:

- **Temperature** (positive correlation)
- Rainfall (positive correlation)
- Elevation (negative correlation)
- Normalized Difference Vegetation Index (positive correlation)
- Land use, specifically irrigated crops and populated forests (positive correlation)

Earth Observation for Epidemics of Vector-borne Diseases / EuroGEO Action Group



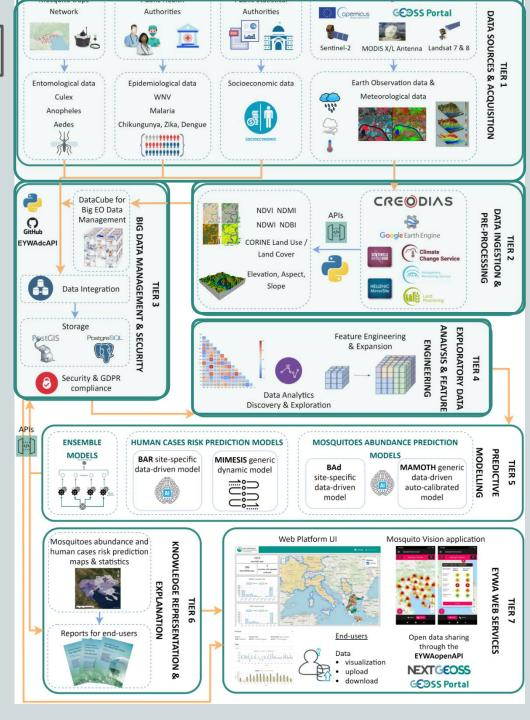
. Parselia, E.; Kontoes, C.; Tsouni, A.; Hadjichristodoulou, C.; Kioutsioukis, I.; Magiorkinis, G.; Stilianakis, N.I. Satellite Earth Observation Data in Epidemiological Modeling of Malaria, Dengue and West Nile Virus: A Scoping Review. *Remote Sens.* **2019**, 11, 1862. https://doi.org/10.3390/rs11161862



Making it work

- Time-series entomological, epidemiological, socio-economic, satellite Earth Observation, meteorological and geomorphological data
- ☐ 36 features for each of the 39.000 mosquito collections in our database.
- ☐ A "MAMOTH" feature space I 0-years time series of data for mosquito-traps network in I 0 regions in Europe.
- **Environment proxies** (Sentinel 2, Landsat 7/8):
 - Normalized Difference Vegetation Index (NDVI)
 - Normalized Difference Moisture Index (NDMI)
 - Normalized Difference Water Index (NDWI)
 - Normalized Difference Build-Up Index (NDBI)
- Meteorological Data (Copernicus ERA-5, MODIS, IMERG):
 - Wind, Land Surface Temperature (LST),
 Rainfall
- ☐ Geomorphological Data (Alos Palsar, Copernicus Water & Wetness):
 - Elevation, Aspect, Slope
 - Composite features





Earth Observation for Epidemics of Vector-borne Diseases / EuroGEO Action Group



EYWA outreach after our distinction Prize European Commission

EO creates
opportunities
for Health &
Epidemics



My sincere congratulations to EYWA – the winner of the EIC Horizon Prize on Early Warning for Epidemics. The solution, based on Earth observation and other data, improves Europe's preparedness to fight vector-borne diseases, also addressing the effects of climate change on human health, at home and abroad. A special mention goes to the other two finalists of this important prize, D-MOSS and FARSEER, for their outstanding work. I am both proud and grateful that European excellence has demonstrated once again to be capable of providing solutions to global challenges.

Mariva Gabriel

Commissioner for Innovation, Research, Culture, Education and Youth

#eicHorizonPrize



European

Earth Observation for Epidemics of Vector-borne Diseases / EuroGEO Action Group







EYWA Press Release

EO creates opportunities for Health & **Epidemics**



EYWA system wins the 1st EIC Horizon Prize on Early Warning for Epidemics

In April 2018, the European Commission launched a €5 million prize for an early warning system for epidemics.

The prize rewards the development of a scalable, reliable and cost-effective early warning prototype system based on Earth Observation data to forecast and monitor outbreaks of vector-borne diseases.

EYWA | The Winner of the EIC Horizon Prize on Early Warning for Epidemics

Developed in the context of EuroGEO Action Group "Earth Observation for Epidemics of Vector-borne Diseases - EO4EViDence", Early WArning System for Mosquito-borne Diseases (EYWA) is a game changer in the domain of epidemics. It transforms scientific knowledge into decision-making and contributes significantly to combating and controlling the threat of mosquito-borne diseases.

The solution enhances mosquito surveillance and control at various spatio-temporal scales and in different climatic zones, and guides day to day prevention and mitigation actions. It significantly reduces the entomological risk and results in the aversion of human cases in thousands of villages where EYWA is employed.

The technological novelty of EYWA lies in the efficient handling of multiple data sources such as entomological, epidemiological, Earth Observation, crowd and ancillary geospatial data, along with dynamic and data driven models to generate knowledge on the mosquitoes' abundance and pathogens' transmission. Thanks to data provided by Copernicus satellites and Copernicus Core Services, EYWA reliably depicts the dynamics of mosquito habitats and breeding sites. The system capitalizes on European investments in Earth observation and cloud-based data repositories and capacities (i.e. DIAS, GEOSS, NextGEOSS).



EYWA was recently onboarded as a pilot to the e-shape community with the main objective to further augment the database of entomological data from non-European territories and evolve the suite of predictive models to include non-European areas where the climate conditions are very different to those found in Europe.

This accomplishment is a significant milestone and an exceptional example of the unlimited Earth Observation power and the societal benefits that can derive from harnessing space technology.

EYWA partners

Partner	Country
National Observatory of Athens (NOA) – BEYOND Centre of Earth Observation Research and Satellite Remote Sensing	Greece
Ecodevelopment S.A. (ECODEV)	Greece



















University of Patras, Physics Department, Laboratory of Atmospheric Physics (LapUp)

Useful links:

- https://www.youtube.com/watch?v=RNZFRNDSBVY
- https://ec.europa.eu/info/news/eic-horizon-prize-early-warning-epidemics-commissionawards-eu5-million-winning-project-2022-jan-17 en
- http://beyond-eocenter.eu/index.php/web-services/eywa

Contact us:

Haris Kontoes

Mirka Rossi

Coordinator of EuroGEO Action Group for Epidemics & Lead Partner of EYWA kontoes@noa.gr

+302103490012 | +306932208817

Communications Coordinator of EYWA mrossi@noa.gr

+302103490125 | +306937138133

Euro**G€**O















Earth Observation for Epidemics

of Vector-borne Diseases /

EuroGEO Action Group



EYWA outreach after our distinction Prize International publicity

EO creates
opportunities
for Health &
Epidemics



https://earthobservations.org/geo_blog_obs.php?id=545



Earth Observation for Epidemics of Vector-borne Diseases / EuroGEO Action Group

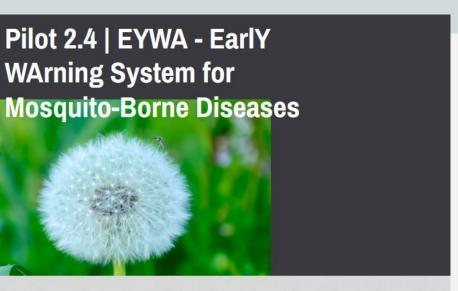


https://ec.europa.eu/research-and-innovation/en/horizon-magazine/observations-sce-help-scientists-get-one-step-ahead-tiny-deadly-mosquito



EYWA outreach after our distinction Prize e-shape publicity | onboarded pilot





home / showcases / pilot 24 | eywa - early warning system for mosquito-borne diseases

More than 80% of the global population lives in areas at risk of at least one major Vector-Borne Disease

There is a constantly increasing need to innovate on how the continuous threat of MBDs are confronted, treated but most of all foreseen. This gave birth to the idea of EYWA, an integrated and contemporary EarlY Warning System (EWS) for MBD, which utilizes state-of-the-art AI/ML technologies and furthermore assimilates big EO data and geo-spatial information, embodying a complete, adaptable (scalable, and replicable) and operational European EWS. EYWA offers operational and pre-operational services for MBD

Under the e-shape pilot EYWA will seek to further augment the database of entomological data from nonclimate conditions are very different to those found in Europe. This will help make the model predictions even more robust in the face of different inputs. Furthermore, there will be an assessment of the combined accuracy gain of the mosquito abundance model MAMOTH with the dynamic epidemiological model MIMESIS for the West Nile virus (WNV) risk.

16 January 2022

EYWA our new onboarded pilot wins the 1st EIC Horizon Prize on **Early Warning for Epidemics**

Congratulations to our new onboarded pilot EYWA for winning the first "EIC Horizon Prize on Early Warning for Epidemics". This accomplishment is a significant milestone and an exceptional example of the unlimited Earth Observation power and the societal benefits that can derive from harnessing space technology.






GEO blog article | EYWA system wins the 1st EIC **Horizon Prize on Early Warning for Epidemics**

Read the dedicated article in GEO blog regarding our new onboarded pilot EYWA for winning the first "EIC Horizon Prize on Early Warning for Epidemics".

20 February 2022

Read the dedicated article about the EYWA system in the Horizon magazine!

How observations from space help scientists get one step ahead of the tiny but deadly mosquito?



Showcase 2 - Pilots

(VBD), with more than 700.000 deaths at a global scale (WHO, 2020). Mosquitoes are the protagonists of these vectors, transmitting pathogens to living beings with the most important being the Mosquito-Borne Diseases (MBDs) in Europe, namely West Nile Fever linked to Culex mosquitoes, Malaria linked to Anopheles mosquitoes and Chikungunya, Dengue and Zika linked to Aedes mosquitoes.

outbreak (TRL >7 up to 9) in five countries (France, Germany, Greece, Italy, Serbia).

Stay In The Loop!

Pilot 21 | EO-based surveillance of

Pilot 2.2 | EO-based surveillance of

nealth risks profiling in the urban

mercury pollution



EYWA outreach after our distinction Prize

Useful links:

- http://beyond-eocenter.eu/index.php/web-ser vices/eywa
- □ https://www.youtube.com/watch?v=RNZFRN

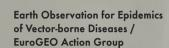
 DSBVY
- https://ec.europa.eu/info/news/eic-horizon-pri ze-early-warning-epidemics-commission-awar ds-eu5-million-winning-project-2022-jan-17_e n
- https://e-shape.eu/index.php/showcases/pilot-2-4-eywa-early-warning-system-for-mosquitoborne-diseases
- https://e-shape.eu/index.php/news-events/eyw a-our-new-onboarded-pilot-wins-the-lst-eichorizon-prize-on-early-warning-for-epidemics

Contact us:

kontoes@noa.gr

(Coordinator of EuroGEO Action Group for Epidemics | Lead Partner of EYWA)















Earth Observation for Epidemics of Vector-borne Diseases / EuroGEO Action Group



Thank you!

15 Partners | 5 Countries

Greece

National Observatory of Athens (NOA) – BEYOND Centre of EO Research & Satellite Remote Sensing

Ecodevelopment S.A

University of Patras – Physics Department - Laboratory of Atmospheric Physics (LapUP)

Dimitrios Vallianatos (IDCOM)

Aristotle University of Thessaloniki

University of Thessaly, Medical School. Laboratory of Hygiene and Epidemiology

Italy

Istituto Zooprofilattico Sperimentale delle Venezie (IZSVe)

Edmund Mach Foundation

University of Trento

Serbia

University of "Novi Sad", Faculty of Agriculture, Laboratory for Medical and Veterinary Entomology

Scientific Veterinary Institute "Novi Sad"

University of Novi Sad, Faculty of Medicine

Germany

German Mosquito Control Association (KABS)

Bernhard Nocht Institute for Tropical Medicine

France

EID Méditerranée